




#### **Overall Goals of the Report**

- Figure out what been done in past
- Summarize lessons learned from these past habitat efforts.
- Determine the "cost effectiveness" of the projects



#### **Historical Context**

- Delta of the 1800's
- Land Use Priorities
- Nature of Levee Construction



# The Delta Today





## **Protecting Existing Levee Habitat**

#### **Regulatory Requirements**

- Endangered Species Acts
- Clean Water Act
- Fish and Game Code



#### **Drivers for Levee Habitat Enhancement**

#### **Legislative Vision**

- **✓** SB 34
- **AB** 360
- Delta Reform Act



#### What are the constraints?

- Regulatory requirements
- Feasibility
- Landowner interest

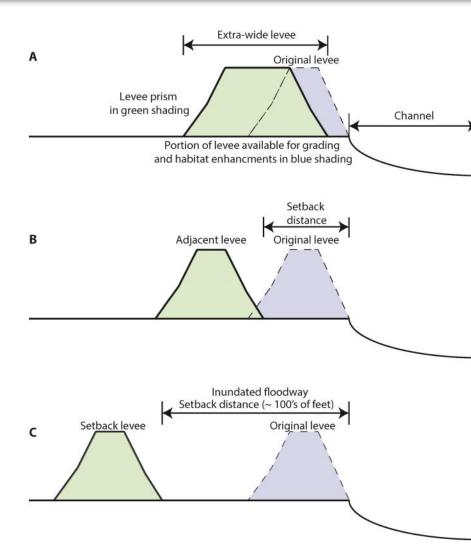


# What are the options for improving habitats along levees?

Habitat Berm/ Extra-Wide Levee


Adjacent Levee


Setback Levee



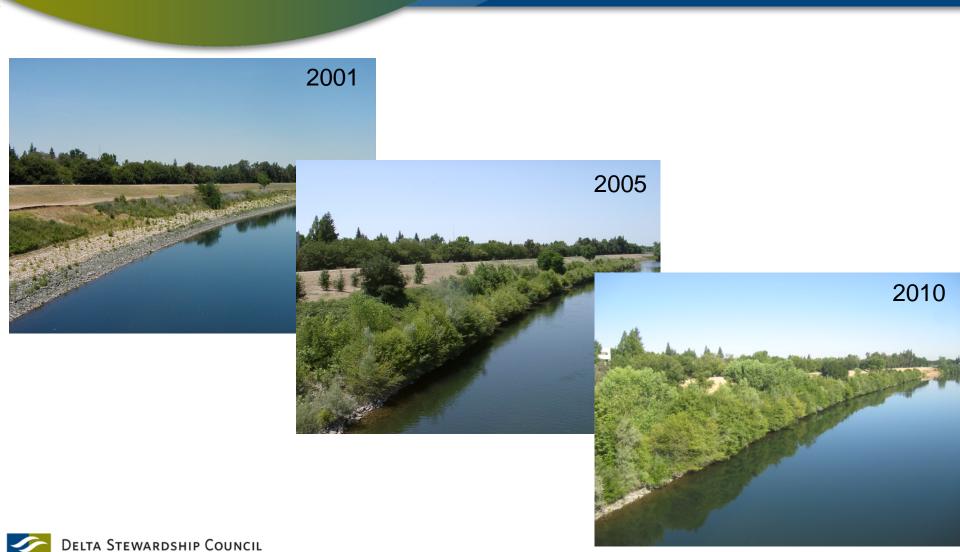


# **Beaver Slough**





# **Lower American River**



# **Insights Learned**

- Local Site Characteristics
- Riprap effects
- Vegetated Channel Margin Habitat



# **Insights Learned**

- Instream Woody Material
- Elevation Matters
- Habitat Size and Connectivity



## **Recommended Next Steps**

Track the incremental cost of habitat improvements





# **Recommended Next Steps**


- Use landscape-scale planning to guide project location and design.
- Measure fish and wildlife response through a standardized regional monitoring program.





#### **Future Planning Efforts**

- Upcoming Delta Plan Ecosystem Amendment
  - Levee Habitat SitingGuide



#### Acknowledgments

#### **Co-Authors:**

Darcy Austin (Delta Science Program)

Jessica Davenport (now with California Coastal Conservancy)

Jahnava Duryea (now with NMFS)

Daniel Livsey (now with USGS)

#### **Advisors and Supporters:**

Advisory Committee members
Interviewees
Commenters

